
Introduction —Rikuzen-Takata, Five Years Passed since 3.11.2011—

Restoration of Disaster Areas Continues

East Japan was damaged by the great earthquake, especially along the northern pacific coast, by the tsunami occured accordingly. Much of the existed buildings - public facility, school, house, commercial - was swept away by the tsunami. Simple restoration would not be suitable, and problems such as relocation of housing area or construction of high seawall that have become serious.

It's been five years since the earthquake. It may seem that revitalization activities are making good progress. However, there are problems have become more serious as time passed by.



Construction of high seawall and Landfill



Still filled with all rubbled



2012 Rubble removal progressed



Landfill construction began



2014 Construction of public housing

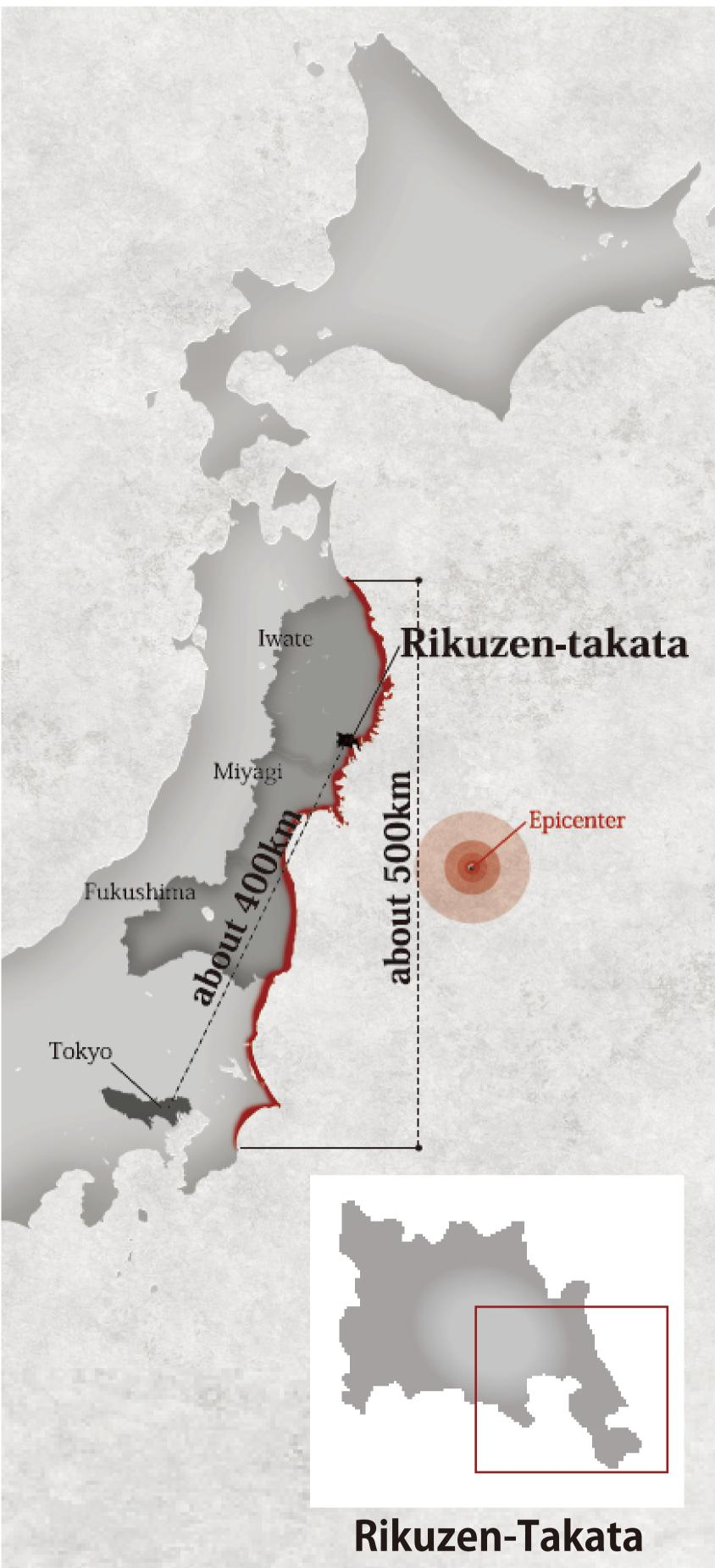


Construction of housing on upland

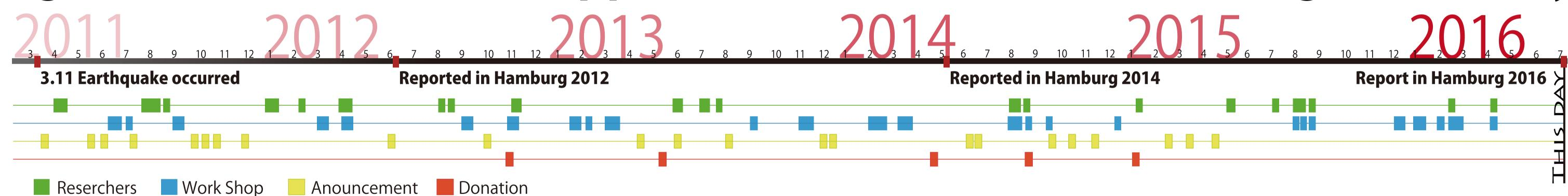


Sand transportation finished, landfill construction continues





Agendas, Research and Support Activities of Urban Planning Laboratory



Our laboratory keep visiting Rikuzen-Takata and support their restoration activities. For example, making geographic models and reproduced housing models to support their discussion, and doing research on residents' perspective of temporary housing.



Geographic model to study on seawall



Research of temporary housing

Contents of Presentation

Introduction—Rikuzen-Takata, Five Years Passed since 3.11.2011— Extended Emergency Temporary Housing and Housing Reconstruction Relocation Problem of Temporary Shopping Place Large-Scale Civil Engineering Project Community Design Utilizing Tsunami Evacuation Map "Nigechizu" Community Safety Program that Mixed Art and Nigechizu

